









Making Space for Nature in Kent and Medway

Potential Measures Workshops 14th May – 23rd May 2024 Summary of attendance









Attendance

Four half-day workshops were held at four different locations (Chatham, Cranbrook, Birchington and Lenham). The purpose of these workshops was to get stakeholder input into the identification of potential measures that would enable the delivery of the Local Nature Recovery Strategy priorities for Kent and Medway. In total, 137 people attended, representing 95 different organisations, bodies, businesses, affiliations etc.

Location	Date	Number attending
Chatham	14 th May 2024	27
Cranbrook	16 th May 2024	25
Birchington	21 st May 2024	40
Lenham	23 rd May 2024	45

Of these 137 attending, 55% were stakeholders (individuals) that had attended a previous workshop (either the first series of pressures and priorities workshops in January-February 2024 and/or the second series of priorities shortlisting workshops in May 2024). 45% (62 people) were individuals not previously engaged in the work. From these 62, 31 new organisations, bodies, businesses, affiliations etc (plus 3 new individuals) were represented (underlined).

Abbey Farm Adonis Blue Alkham Parish Council Alkham Village Ashford Borough Council Aylesford Parish Council Bird Wise North Kent **Birling Estate** Brett Group British Horse Society Bumblebee Conservation Trust Canterbury City Council Canterbury District Biodiversity Network Canterbury Golf Club & Friends of Old Park **Canterbury Ramblers** Chilham PC Cliffend Green Group CPRE Kent Dane Valley Woods Dartford Borough Council Deal and Walmer Town Council Dover District Council Eckley Farms Elham Environment Group **Environment Agency**

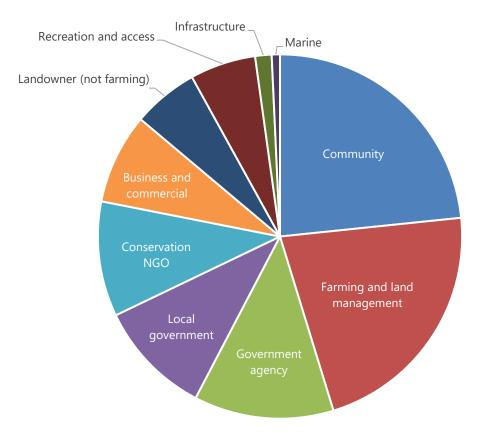
Environment Bank Farmer (unnamed location) x2 Farmer Goudhurst Faversham Town Council Fawkham Parish Council Forestry Commission Friends of Betteshanger Friends of Capstone Park Friends of Oaken Wood FWAG - NEK Cluster Hadlow Estate HE Hall & Son Ltd High Weald National Landscape **High Weald Swifts** Hoo Peninsula Hoopers Farm Hunton Parish Council Individual/residents JE Scott and Son, Faversham John Thatt & Co. KCC Countryside Access & PROW Kent & East Sussex Railway Kent and Medway Economic Partnership Kent County Council Kent Mammal Group

- Kent Nature Partnership Kent Ornithological Society Kent Ramblers Kent Wildfowlers and Conservation Assoc. Kent Wildlife Trust Little Hook Farm, Charing Lloyd Bore Ltd Lower Medway IDB Marden Famer Cluster Marden Wildlife Medway Council National Farmers Union National Trust Natural England Nature Friendly Farming Network Oare Parish Council Pasture for Life Peabody **Pippins Farm Pembury** Price Whitehead Rainham Eco Hub Rebel Farmer & Kent Food Hubs
- RSPB Save Minster Marshes/Get Wild SES Water Small Scale landowner (Hood's Wood) South East Water Southern Housing Staple Wildlife Friendly Village Studios Sam Causer Swale Borough Council Thanet Coast Project (NE Kent MPA) Thanet District Council The Rural Planning Practice Tree and Pond Wardens Tunbridge Wells Borough Council Uckfield Town Council Verdant Carbon Ltd Vote Climate Wealden District Council Windmill Community Gardens Margate Winterwood Farms Ltd Wye with Hinxhill PC ZSL

Sectors represented

The community sector (friends of groups, community groups, recorders and parish/town councils) and farming/land management sectors had the highest attendance. There was good representation from local government, government agencies, conservation NGOs and farming and land management. A dedicated coastal and marine workshop held the month before meant that marine sector representation was low. All but the health and academic sector was represented across the three workshops. Non-attendance by the health sector was anticipated following discussions with representatives of this group and given the dedicated workshop on health and access scheduled for July 2024.

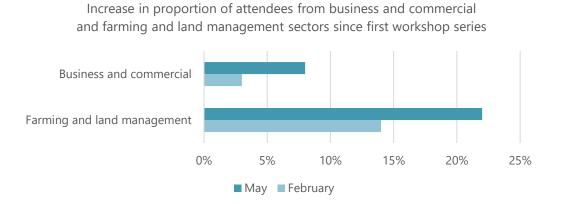
Sector	Number attending	Percentage
Community	32	23%
Farming and land management	30	22%
Government agency	17	12%
Local government	14	10%
Conservation NGO	14	10%
Business and commercial	11	8%
Landowner (not farming)	8	6%
Recreation and access	8	6%
Infrastructure	2	1%
Marine	1	1%



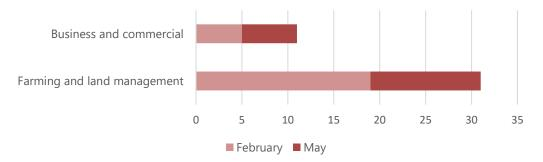
62 individuals attended the workshops that hadn't previously participated, bringing in new, additional sector representation to the project.

Sector	Total number attending	Number of new individuals	New stakeholders represented
Community	32	14	12
Farming and land management	30	16	12
Government agency	17	6	0
Local government	14	4	1
Conservation NGO	14	4	1
Business and commercial	11	10	6
Landowner (not farming)	8	3	1
Recreation and access	8	4	0
Infrastructure	2	1	1
Marine	1	0	0

The most notable gains in sector engagement gains was in farming and land management and business and commercial, where the project not only saw a marked increase in attendance from these sectors but also new individuals and new, discrete stakeholders.



Increase in new, discrete stakeholders from business and commercial and farming and land management sectors since first workshop series











Sun Pier House, Chatham – 14th May 2024

















Cranbrook Vestry Hall, Cranbrook – 16th May 2024

















Quex Barn, Birchington – 21st May 2024



















